Wildlife Management Division

Elk 19.31.14 NMAC

November 30, 2018
State Game Commission Meeting
Roswell, NM

Public Comment on Proposed Changes

- 455 attendees at 9 public meetings
- 263 submissions (emails, letters, comment cards)
- Supportive of ≥ 1 aspect of final proposal (57)
- Non-supportive of ≥1 aspect of final proposal (23)
- Senior/Youth hunts (17)
 - support senor hunts = 7, opposed to reducing youth = 8, other = 2*
- COER & GMU boundary comments (36)
 - support final proposed = 14, opposed = 5, other suggested changes = 17
- Private/public allocation & draw process (101)
 - Allocation = 56, draw process = 45
 - 13 make public/private dates consistent
 - 11 put EPLUS maps online and/or post property
- Other season/bag limit/license change recommendations (28)
- Other/unrelated (18)

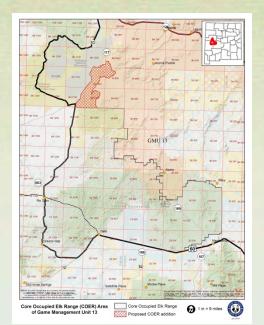
Proposed Changes Summary

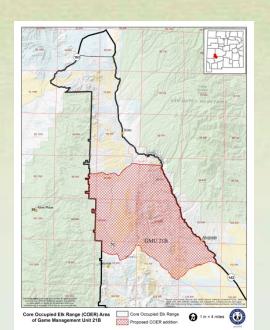
- Adjust season for calendar date shifts
- Adjust licenses to current publicprivate split
- Youth encouragement hunts
 - Sell to youth for 1st 14 days, then open to seniors 65 years & older
- Move APR hunts to draw
- Adjust COER boundaries in primary elk management zone



SW Area

- GMU 13 (Datil Herd):
- COER: Extend boundary to NW (include Narrows area)
- GMU 19 (White Sands Missile Range):
 - Create any-legal-weapon draw hunt of 3 ES licenses
- <u>GMUs 21A-B, 23, 24 (Lesser Gila Herd)</u>: Stable to slightly increasing (42:100:38*)
 - Create late season MB archery hunts of 15 licenses in GMUs 21A, 21B, 23
 - COER: Extend 21B boundary south

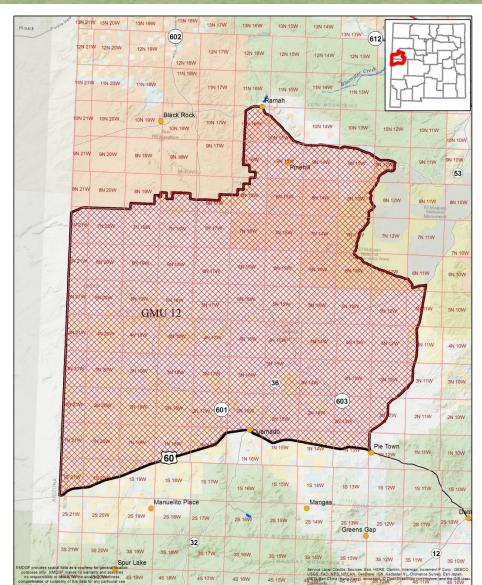




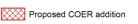
GMU 12 Proposed COER Creation

•GMU 12 (Fence Lake Herd)

- Create COER boundary
- Quality designation
- •10% increase in licenses across all bag limits (MB/A/ES)
- Move APR hunt into draw



Core Occupied Elk Range (COER) Area of Game Management Unit 12







SE Area

• <u>GMU 30</u>:

Create Oct. 1-5 hunt of 10 ES (any-legal-weapon) licenses

GMU 34 (Sacramento Herd):

- Increase draw A licenses to 3 hunts (350 licenses), maintain youth A licenses at 120
- Change MB hunts to ES hunts
- Change APR hunt to APR/A hunt and put in draw
- COER: Expand boundary east and west

GMU 36 (Ruidoso Herd):

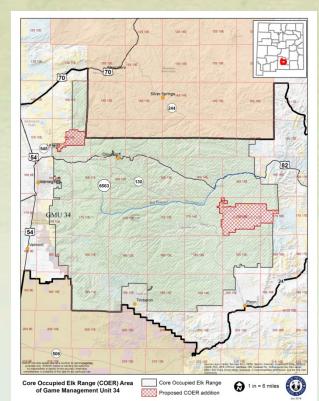
Increase MB and ES licenses by 15%

• <u>GMU 37</u>:

- Move 10 MB licenses to new Oct. 1-5 hunt
 - (any-legal-weapon)
- Put late season bow APR hunt in the draw

GMU 38:

Create Oct. 1-5 hunt of 10 ES (any-legal-weapon)



NE Area

- Special management zone designation
 - GMUs 46, 54, 55
- GMU 42/47/59
 - Combine units to create new ES hunts; 1 any-legal-weapon hunt Oct. 1-5 (5 licenses) and 2 archery hunts in Sept. (10 licenses each).
- GMU 45 (Pecos Herd):
 - No changes
- GMU 48 (Whites Peak Herd):
 - Move Dec. MB hunt to Oct.
- **GMU 55**
 - Valle Vidal: Separate YO and adult hunts
 - Colin Neblett: Combine north and south hunt zones
- GMU 56 and 57/58
 - Create new any-legal-weapon MB hunt Oct. 1-5 (5 licenses each)
- GMU 53 (Ute-Midnite-San Cristobal Herd):
 - No Changes

NW Area

• GMU 2 (San Juan Herd):

- Remove from Quality designation
- Create late season hunt in 2C (50 licenses)

GMUs 4, 5B, 50, 51, 52 (Northcentral Herd):

- GMU 4: Change bag limit on WMAs and private land from MB to MB/A
- Create new A hunt of 15 licenses (any-legal-weapon) on Rio Chama WMA
- Include Rio Chama as part of the Humphrees archery hunt.

GMUs 6A-C, 7 (Jemez Herd):

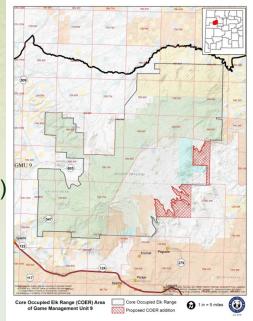
- GMU 6B: Eliminate MI hunt, increase youth hunts from 35 → 60
- Change MB bag limit to ES
- Increase ES bow hunts by 5 licenses each

• GMU 9 (Mt. Taylor Herd):

- Eliminate all cow hunts
- Reduce MB and ES licenses by 25%
- COER: Expand to east to include elk winter range

• <u>GMU 14</u>:

Create Oct. 1-5 hunt of 10 ES licenses (any-legal-weapon)





2017 Harvest Data



Statewide 36,704 licenses sold/converted 81% of hunters reported 39% successful in harvesting Estimated statewide harvest

Bulls = 8,367, Cows = 6,021

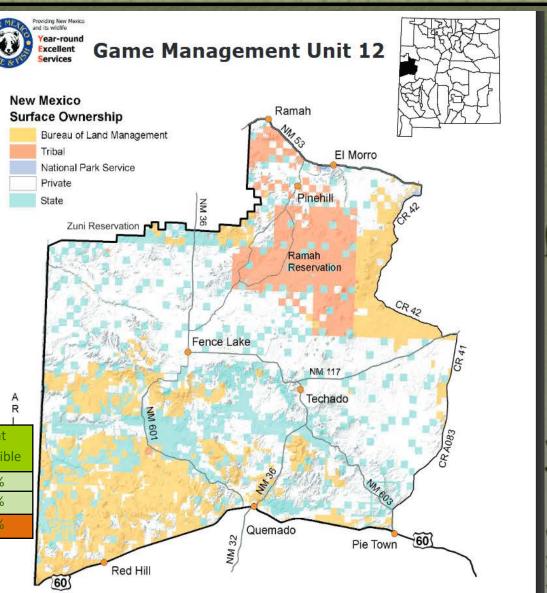
Satisfaction rating = 3.66

Land Type Breakdown

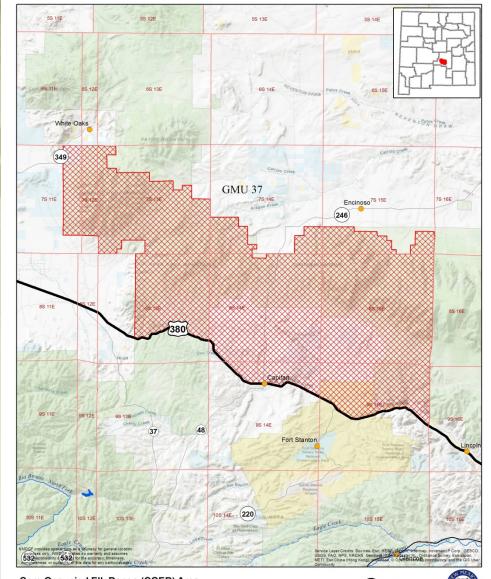
ĺ	Land		
ı	Type	Acres	Percent
ı	PRIVATE	866,183	57%
ì	PUBLIC	647,187	43%
	TOTAL	1,513,370	100%

Accessibility

Owner	Access Questionable	Accessible by Public	Total	Percent Accessible
BLM	12,638	336,193	348,831	96.37%
STATE	59,518	238,838	298,356	80.05%
TOTAL	72,156	575,031	647,187	88.85%



GMU 37 Proposed COER Creation



Core Occupied Elk Range (COER) Area of Game Management Unit 37

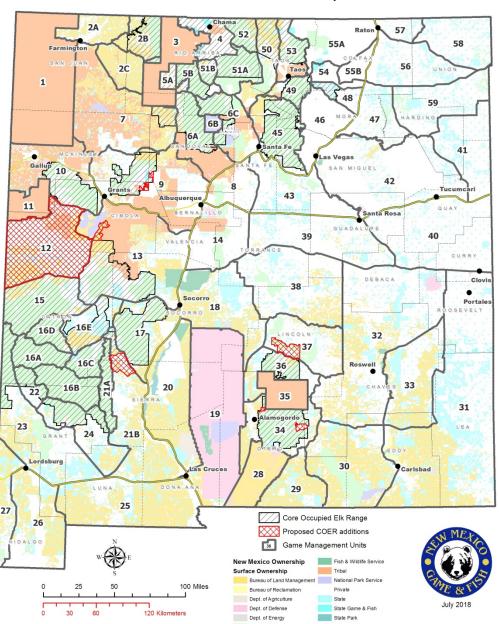




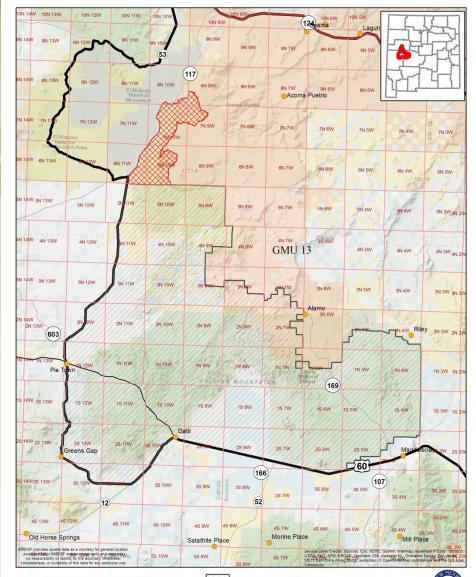




New Mexico COER Areas & Proposed Additions



GMU 13 Proposed COER Expansion



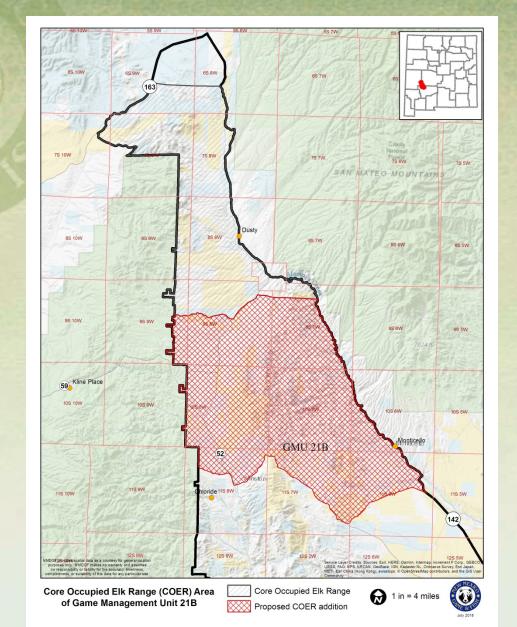
Core Occupied Elk Range (COER) Area of Game Management Unit 13

Core Occupied Elk Range
Proposed COER addition

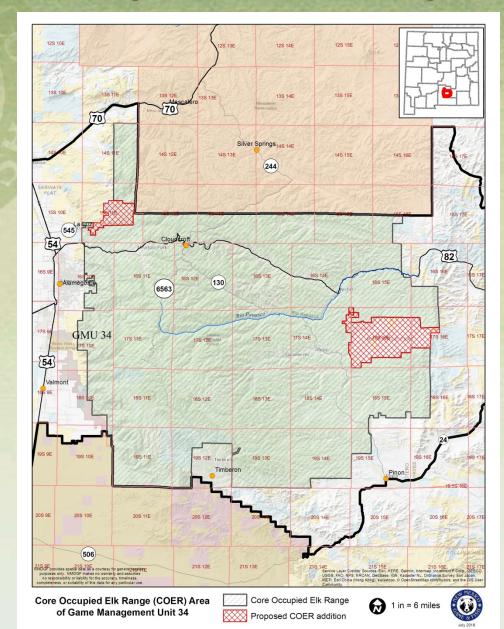
1 in = 9 miles



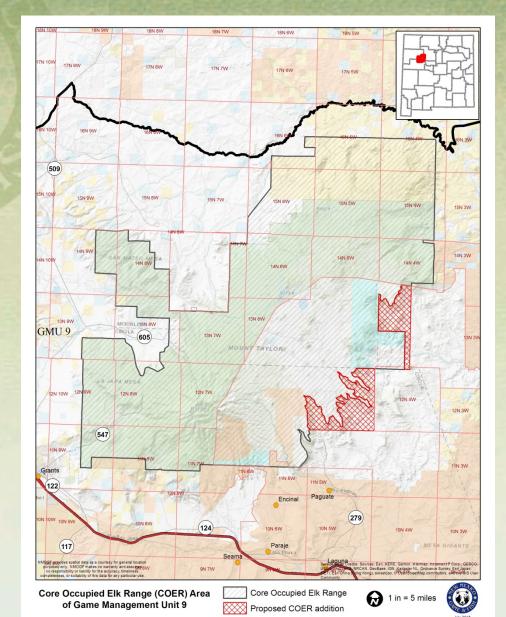
GMU 21B Proposed COER Expansion



GMU 34 Proposed COER Expansion



GMU 9 Proposed COER Expansion



NMDGF Elk Herd Units

