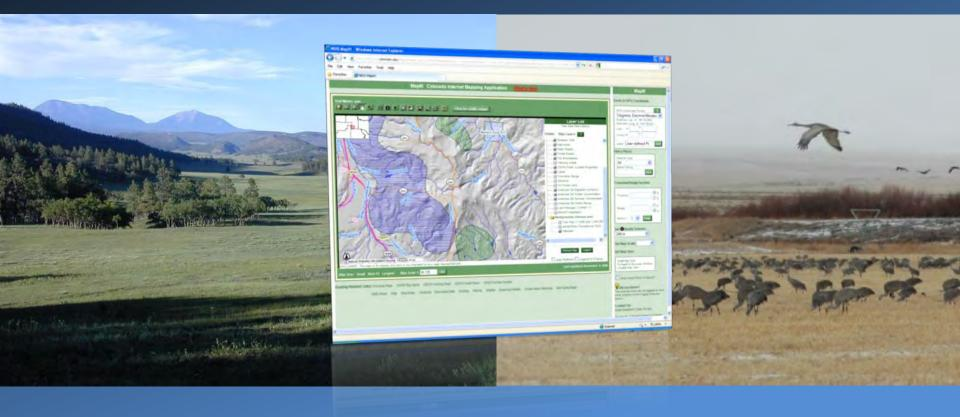
# CO-NM Wildlife Corridors Decision Support System




## Context

2007 Corridors Resolution

2008
Corridors Initiative Report
Wildlife Council
Decision Support
Systems

2009 CO-NM MOU



## **Crucial Habitats and Corridors**

Identifying and managing:

**Crucial habitats** 

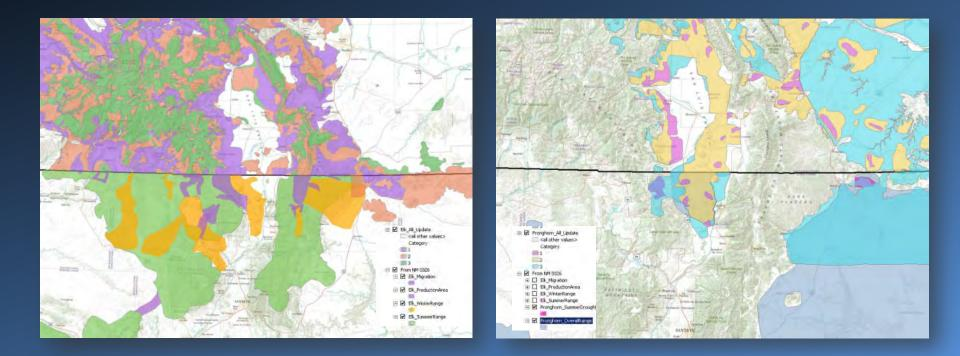
lands and waters that support:

- Migration
- Dispersal
- Range shifts





## The Border Challenge



## Lines of Effort

#### Process

Uses and purposes
Users (agency/public)
Procedures and
"business rules"

### Substance

Target species/habitats
Resolution/scale
Threats
Costs



### **Mechanics**

Data collection
Data development
Data storage/upkeep
Application development

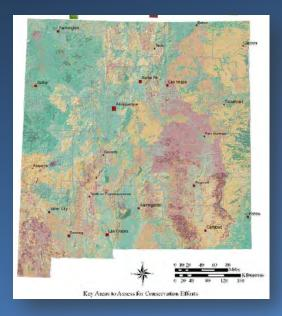


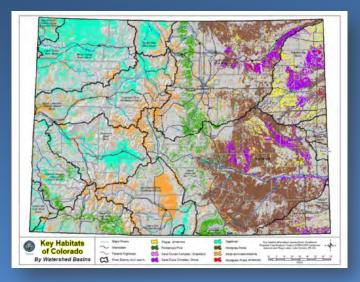




### Targets: Species & Habitats







# Changing Issues



### Stakeholder Engagement

Users

Partners/ Contributors

**Supporters** 

### Milestones

Initiate Project	October 2010
Initiate Stakeholder Outreach	December 2010
Project Prospectus: Define Targets, Habitats, Users	March 2011
Assemble Data Layers, Connectivity Analysis	May – September 2011
Internal Pilot Launch	November 2011
DSS Public Launch	February 2012
Final Report	May 2012

Post May 2012: → Options for state-wide efforts → Outreach & training for system users