



and Natural Heritage New Mexico



Vancouve

Portland

Seattle Washington

### History

North Dakota

Minnesota

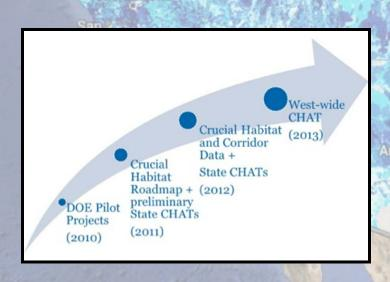
Minneap

 WGA "Wildlife Corridors Initiative Report" and formation of the Wildlife Council

Phase I: Decision Support System pilot projects

Phase II: Crucial Habitat Assessment Tool

Kansas City





Oklahoma

Fort Worth o Dallas

Texas

ustin

ouston

Washington

#### Wildlife Council

WGA needed group to examine wildlife issues and guide west wide policy development

 WGA's "Wildlife Corridors Initiative Report" recommended creating state Decision Support Systems (DSS)

Western governors created the Wildlife Council from state wildlife agency representatives

San Diego OMexica

Fort Worth . Dallas

Vancouver

Seattle

## **Decision Support Systems**

Portland

2009 WGA - Department of Energy MOU

- 2010 WGA White Paper to guide pilot projects and DSS planning
- 2010 NM CO MOU to establish corridor project (one of 8 state pilot projects)
- NM receives \$32,000 from WGA
  - 2011 pilot projects completed and WGA starts the Crucial Habitat Assessment Tool (CHAT) initiative

San Diego Mexical Tucson

Giudad 19 Juarez Minnesota

Minneap

lowa

ansas City

Mis

-

Fort Worth o O Dallas

Texas

ustin

Seattle

#### **Crucial Habitat Assessment Tool**

Portland

2011 Start Phase II CHAT development

- 2011 SRLCC grant for \$95,000 to support state and regional CHAT development
- 2012 additional \$20,000 grant from SRLCC
- 2012 Natural Heritage New Mexico contracted to provide GIS analysis and data management
- 2013 State and Regional CHATs completed and available to the public

Minnesota

Minneapo

owa

isas City

MIS

Ark

Vancouver

Seattle

# Washington WGA CHAT Purpose Dakota

Portland

"In its simplest form, CHAT will be an easily accessible online system of maps displaying crucial wildlife habitat and corridors across the West.

While not intended for project-level approval, CHAT is designed to reduce conflicts and surprises while ensuring wildlife values are better incorporated into land use decision-making, as well as large-scale conservation projects."

San Diego Tucson

Gjudad U Juarez Minnesota

Minneap

lowa

insas City

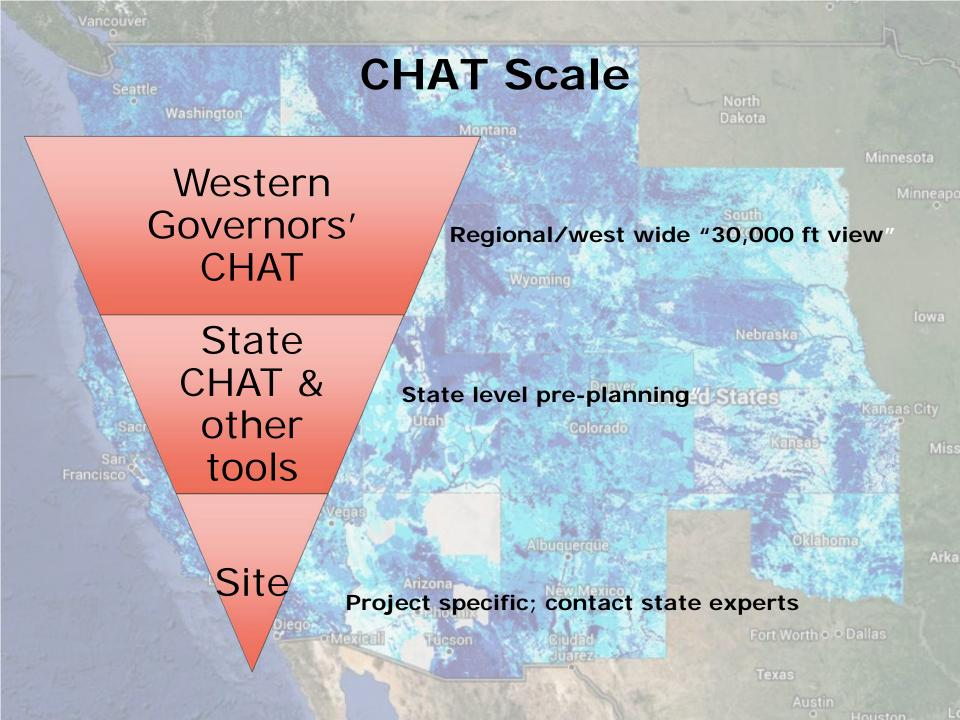
Mis

Arka

Fort Worth o Dallas

Texa

Austin



Seattle

#### **Crucial Habitat Definition**

- <u>Category 1</u>: Rare or fragile wildlife habitats and corridors irreplaceable.
- <u>Category 2</u>: Habitats and corridors which limit a fish or wildlife community or population and are **essential**.
- <u>Category 3</u>: Habitats and corridors that help **maintain** fish and/or wildlife communities or populations loss may cause local or population-level declines.
- <u>Common Habitat</u>: Relatively common habitat that does not limit fish and/or wildlife communities or populations, and more suited for land use conversion.
- Habitat Significance Unknown: Lands likely to have significant wildlife values, but not enough information to know how important.

Juarez

Texas

Minnesota

Seattle

#### What is the CHAT Tool?

Portland

 Three main layers combined into one Crucial Habitat layer

- Categorized 1 mile hexagons
- Web mapping tool
- For landscape scale planning

San Diego Mexica

Phoenix

Species and Habitat of Concern (SOC)

Landscape Integrity (LI)

United States

Species of Economic and Recreational Importance (SERI)

**Crucial Habitat** 

Texas

Austin

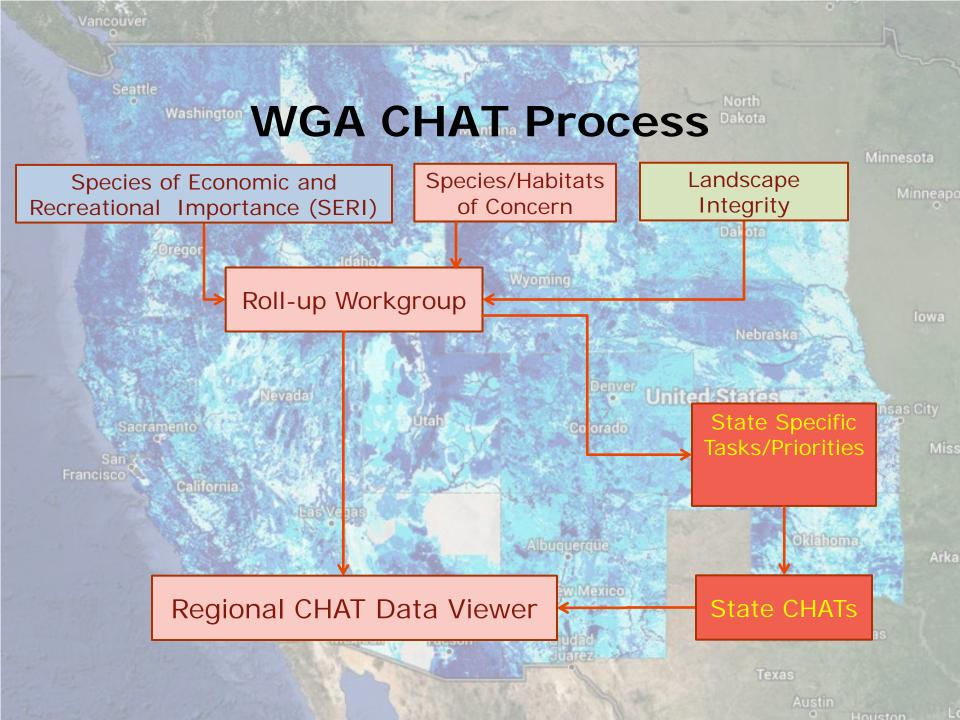
Minneap

owa

non-

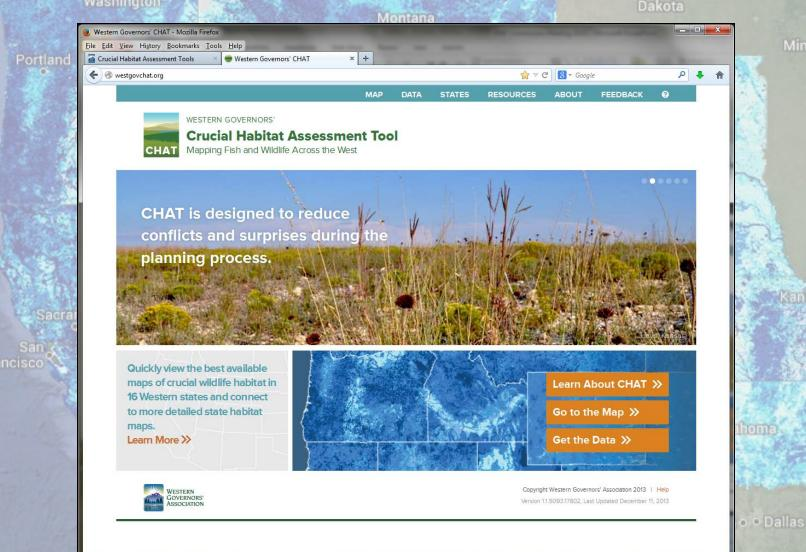
MIGG

Arka



# Western Governors' CHAT webpage

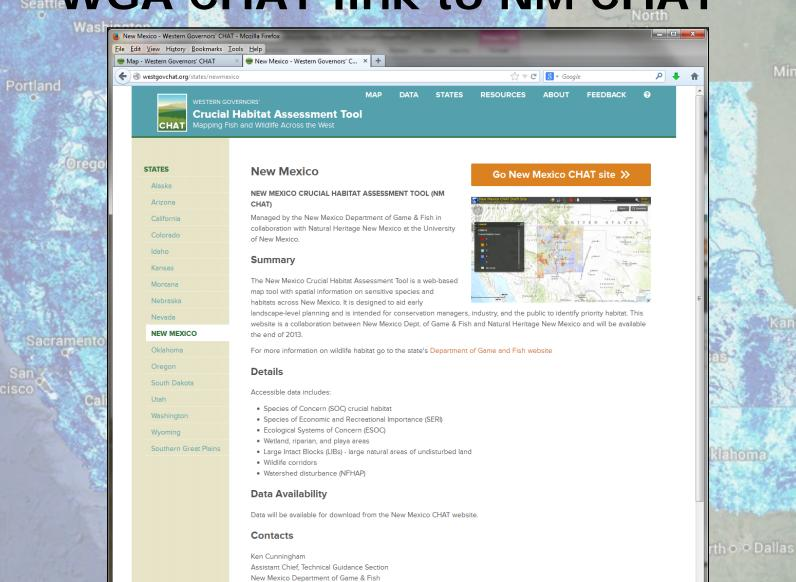
Washington



Kansas City

Vancouver

## WGA CHAT link to NM CHAT



Kenneth.Cunningham@state.nm.us, (505) 476-8114

Minnesota

Minneap

Louis

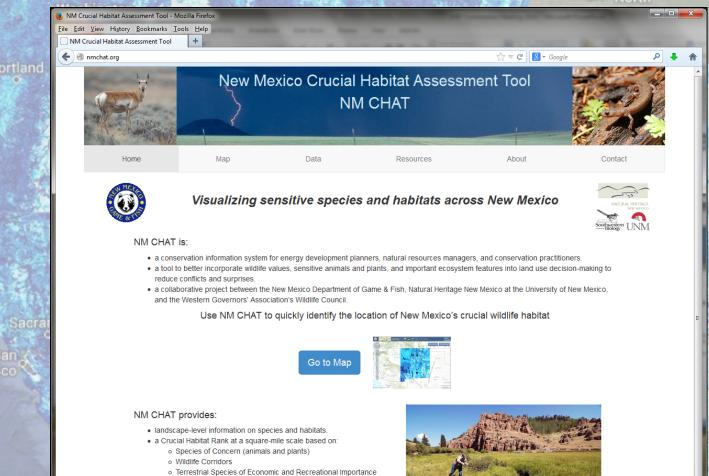
ansas City

Mis

....

Ark

# **NM CHAT webpage**



o Aquatic Species of Economic and Recreational Importance

o Freshwater Integrity (watershed status) o Wetland and Riparian Areas Large Natural Areas

Natural Vegetation Communities of Concern

supplemental spatial data to aid conservation planning.

· links to other information tools.

See Data for details.

o o Dallas

